OPERATOR RESPONSIBILITIES Operating a motor vehicle on National Forest System roads, National Forest System trails, and in areas on National Forest System lands carries a greater

Legend

Roads Open to All Vehicles

==== Trails Open to All Vehicles

50" or Less in Width

Other Public Roads

--- Other Public Trails

▲ FS Campground

? Information Site

Picnic Area

∆ Peaks

70333 Short Route Identifier

Motorized Trailhead

Forest or Unit Boundary

National Forest System Lands

within the National Forest

Wilderness Areas

Lakes and Rivers

Non-National Forest System Lands

This motor vehicle use map identifies those roads,

trails, and areas designated for the motor vehicle use

under 36 CFR 212.51 for the purpose of enforcing the

prohibition at 36 CFR 261.13. This is a limited purpose.

The other public roads are shown for information and

designation under the Forest Service travel management

These designations apply only to National Forest

System roads, National Forest System trails, and

INFORMATION SOURCES

Forest Supervisor's Office

Eldorado National Forest

100 Forni Road

Placerville CA 95667

(530) 622-5061 TTY (530) 642-5122

http://www.fs.usda.gov/eldorado

Amador Ranger District

26820 Silver Drive

Pioneer CA 95666

(209) 259-3774

Georgetown Ranger District

7600 Wentworth Springs Road

Georgetown CA 95634

(530) 333-4312

Pacific Ranger District 7887 Highway 50

Pollock Pines CA 95726

(530) 644-2324

Placerville Ranger District

4260 Eight Mile Road

Camino CA 95709

(530) 644-2324

In case of medical or law enforcement emergencies, dial 911

Please be advised that many areas of the forest are not

covered by regular cell phone service.

VICINITY MAP

Eldorado

National Forest

areas on National Forest System lands.

navigation purposes only and are not subject to

regulation.

· · · · Trails Open to Motorcyles Only

Seasonal Designation (See Table)

Highways, US, State, County

---- Trails Open to Vehicles 50" or Less in Width

Trails Open to Wheeled Vehicles

responsibility than operating that vehicle in a city or other developed setting. Not only must you know and follow all applicable traffic laws, you need to show concern for the environment as well as other forest users. The misuse of motor vehicles can lead to the temporary or permanent closure of any designated road, trail, or area. As a motor vehicle operator, you are also subject to State traffic law, including State requirements for licensing, registration, and operation of the vehicle in question.

Motor vehicle use, especially off-highway vehicle use, involves inherent risks that may cause property damage. serious injury, and possibly death to participants. Drive cautiously and anticipate rough surfaces and features, such as snow, mud, vegetation, and water crossings common to remote driving conditions. By your participation, you voluntarily assume full responsibility for these damages, risks, and dangers. Take care at all times to protect yourself and those under your responsibility.

Much of the Eldorado National Forest is remote. Medical assistance may not be readily available. Cellular telephones do not work in many areas of the Eldorado National Forest. Take adequate food, water, first-aid supplies, and other equipment appropriate for the conditions and expected weather.

ALWAYS REMEMBER TO RESPECT PRIVATE LAND! PROTECT YOUR PRIVILEGE. STAY ON DESIGNATED ROADS AND TRAILS AND IN DESIGNATED AREAS. Read and understand this map in its entirety. If you have

questions please contact the Eldorado National Forest for clarification. As a motor vehicle operator on a National Forest

System road, trail, or area, you must comply with this map, as well as all Federal, State, and local laws and regulations. Compliance with these rules is your responsibility.

PROHIBITIONS

It Is prohibited to possess or operate a motor vehicle on National Forest System lands on the Eldorado National Forest other than in accordance with these designations (36 CFR 261.13).

Violators of 36 CFR 261.13 are subject to a fine of up to \$5,000, imprisonment for up to 6 months, or both (18 U.S.C. 3571(e)). This prohibition applies regardless of the presence or absence of signs. This map does not display nonmotorized uses, over-

snow vehicle uses, or other facilities and attractions on the Eldorado National Forest. Obtain forest visitor information from the local national forest office. Designated roads, trails, and areas may also be subject

to temporary, emergency closures. As a visitor, you must comply with signs notifying you of such restrictions. A national forest may issue an order to close a road, trail, or area on a temporary basis to protect the life, health or safety of forest visitors or the natural or cultural resources in these areas. Such a temporary and/or emergency closures are consistent with the Travel Management Rule (36 CFR 212.52 (b), 36 CFR 261 subpart B).

The designation "road or trail open to all motor vehicles" does not supersede State traffic law.

Motor Vehicle Use Map

Eldorado National Forest

Pacific Ranger District



2024

United States Department of Agriculture

PURPOSE AND CONTENTS OF THIS MAP

The designations shown on this motor vehicle use map (MVUM) were made by the responsible official pursuant to 36 CFR 212.51; are effective as of the date on the front cover of this MVUM; and will remain in effect until superseded by next year's MVUM.

Forest Supervisor, Eldorado National Forest

It is the responsibility of the user to acquire the current MVUM. This map shows the National Forest System roads, National Forest System trails, and the areas on National Forest System lands in the Eldorado National Forest that are designated for motor vehicle use pursuant to 36 Code of Federal Regulations (CFR) 212.51. This MVUM also identifies the vehicle classes allowed on each route and in each area; and any seasonal restrictions that apply on those routes and in those areas.

Designation of a road, trail, or area for motor vehicle use by a particular class of vehicle under 36 CFR 212.51 should not be interpreted as encouraging or inviting use or implying that the road, trail, or area is passable, actively maintained, or safe for travel. Motor vehicle designations include parking along designated routes and at facilities associated with designated routes when it is safe to do so and when not causing damage to National Forest System resources. Seasonal weather conditions and natural events may render designated roads and trails impassable for extended periods. Designated areas may contain dangerous or impassable terrain. Many designated roads and trails may be passable only by high-clearance vehicles or four-wheeldrive vehicles. Maintenance of designated roads and trails will depend on available resources, and many may receive little maintenance.



These roads are open only to motor vehicles licensed under State law for general operation on all public roads within the

Roads Open to All Vehicles:

These roads are open to all motor vehicles, including smaller off-highway vehicles that may not be licensed for highway use (but not to oversize or overweight vehicles under State traffic law).

Trails Open to All Vehicles:

Trails Open to Motorcycles Only:

These trails are open to all motor vehicles, including both highway legal and nonhighway legal vehicles. Trails Open to Vehicles 50" or Less in Width:

These trails are open only to motor vehicles less than 50 inches in width at the widest point on the vehicle. Trails Open to Wheeled Vehicles 50" or Less in Width:

These trails are open only to wheeled, motor vehicles less than 50 inches in width at the widest point.

These trails are open only to motorcycles. Sidecars are not permitted.

Trails Open to E-Bikes:

The Forest Service manages e-bikes as a motor vehicle. Class 1, 2, and 3 e-bikes are allowed on roads designated for all classes of motor vehicles and roads designated for motorized mixed use. Class 1, 2, and 3 e-bikes are also allowed on trails open to all classes of motor vehicles, including motorcycles; and trails designated for those classes of e-bikes. Refer to the Seasonal and Special Vehicle Designation Table for roads and trails that have restrictions on the use of e-bikes

Special Vehicle Designation:

This symbol indicates the road or trail is open to classes of vehicles other than those listed above. Refer to the Seasonal and Special Designation Table for further instructions. Seasonal Designation:

This symbol, used in conjunction with one of the other road or trail symbols, indicates that the road or trail is open only during certain portions of the year. Refer to the Seasonal and Special Designation Table for further instructions.

Other Public Roads and Trails:

Highways, U.S., State Other Public Roads ----Other Public Trails

These symbols are used to show routes the Forest Service does not have jurisdiction over and has not designated for motorized use. These symbols are part of the reference layers showing connections to towns and cities outside the forest boundary.

Short Route Identifier:

This symbol is used for routes that are too short to show a symbol type on the map. The symbol contains the number of the road or trail. Users should refer to the corresponding number in the Short Route Table for designation information.

Milepost Marker:

This symbol is used to display the beginning and ending mileposts of a road that has a change in the designation but not the symbology. Motorized Trail Access:

This symbol indicates a trailhead for access to a motorized route. Not all motorized routes have trailheads and those that

do may range from primitive to developed. **Parking Along Designated Routes**

Motor vehicles may be parked within one vehicle length from the edge of the road surface when it is safe to do so without causing damage to NFS resources or facilities, unless prohibited by State law, a traffic sign, or an order (36 CFR Seasonal Designation All routes with a seasonal designation are open from 04/01 to

Motor vehicles may be parked within one vehicle length from the edge of the road surface when it is safe to do so without causing damage to NFS resources or facilities, unless prohibited by State law, a traffic sign, or an order (36 CFR 261.54).

All routes with a seasonal designation are open from 04/01 to

USDA is an equal opportunity provider, employer, and lender



Maps on the Go! Scan here to access on vour Smart Device

Map Index **Eldorado** National **Forest Parking Along Designated Routes** Motor vehicles may be parked within one vehicle length from the edge of the road surface when it is safe to do so without causing damage to NFS resources or facilities, unless prohibited by State law, a traffic sign,

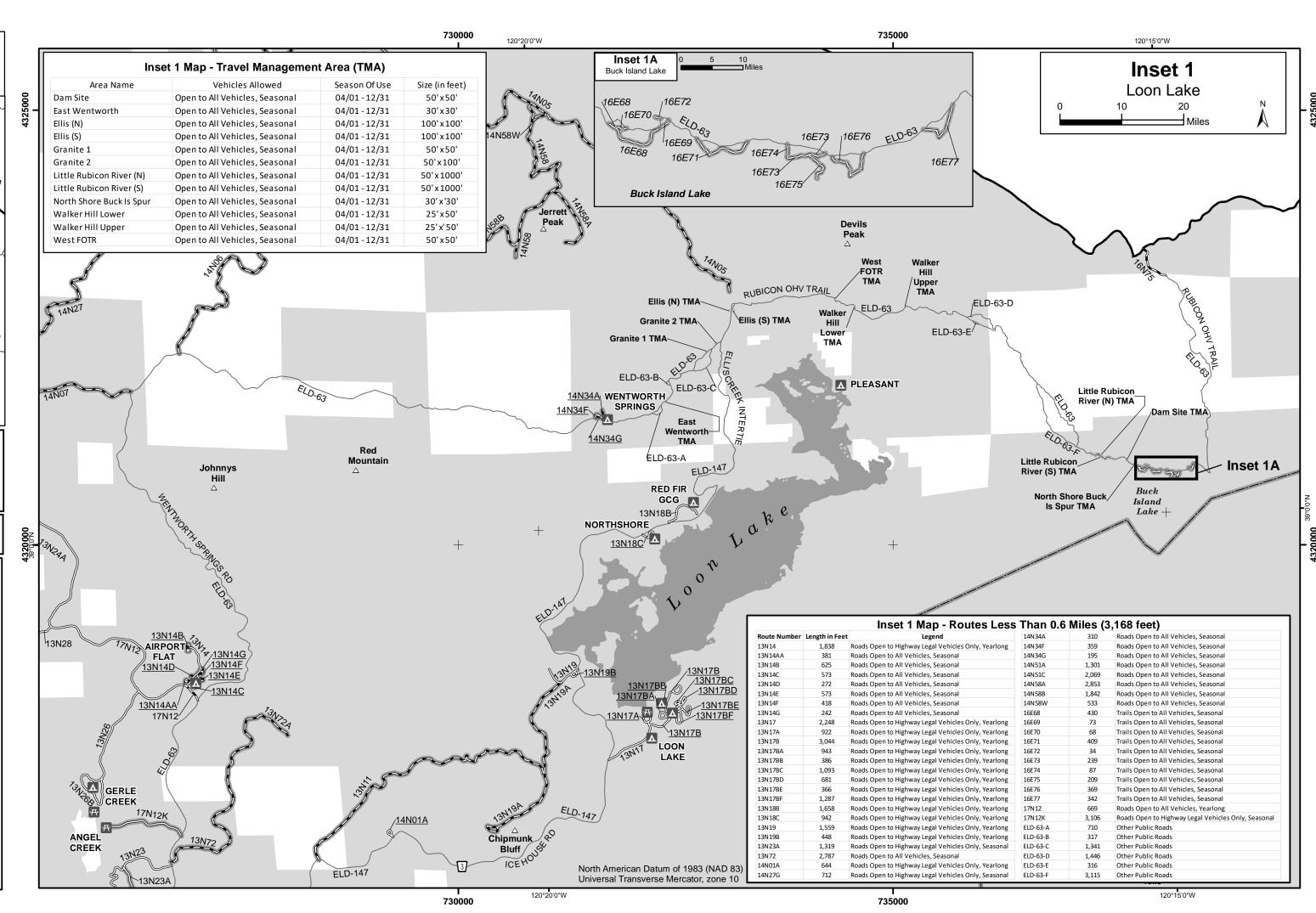
Pacific Ranger District

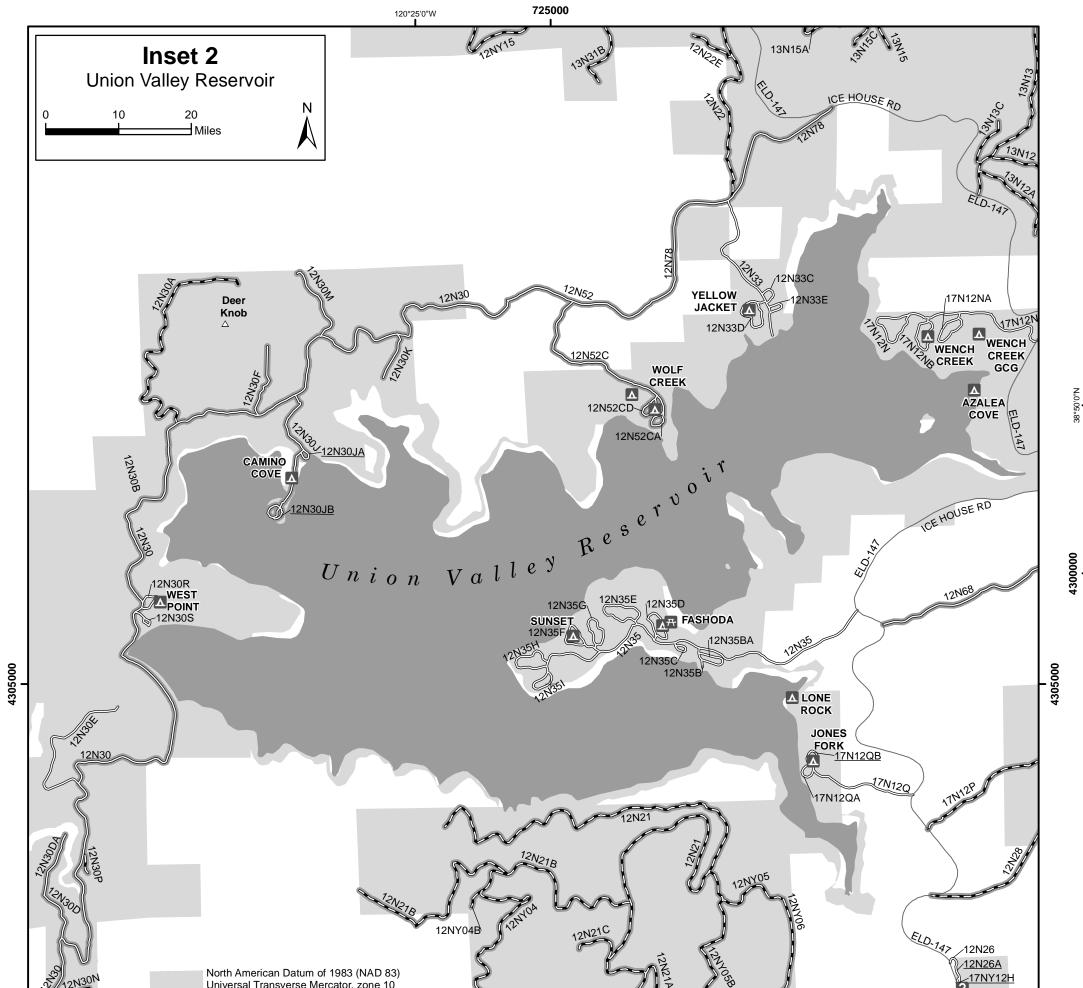
or an order (36 CFR 261.54).

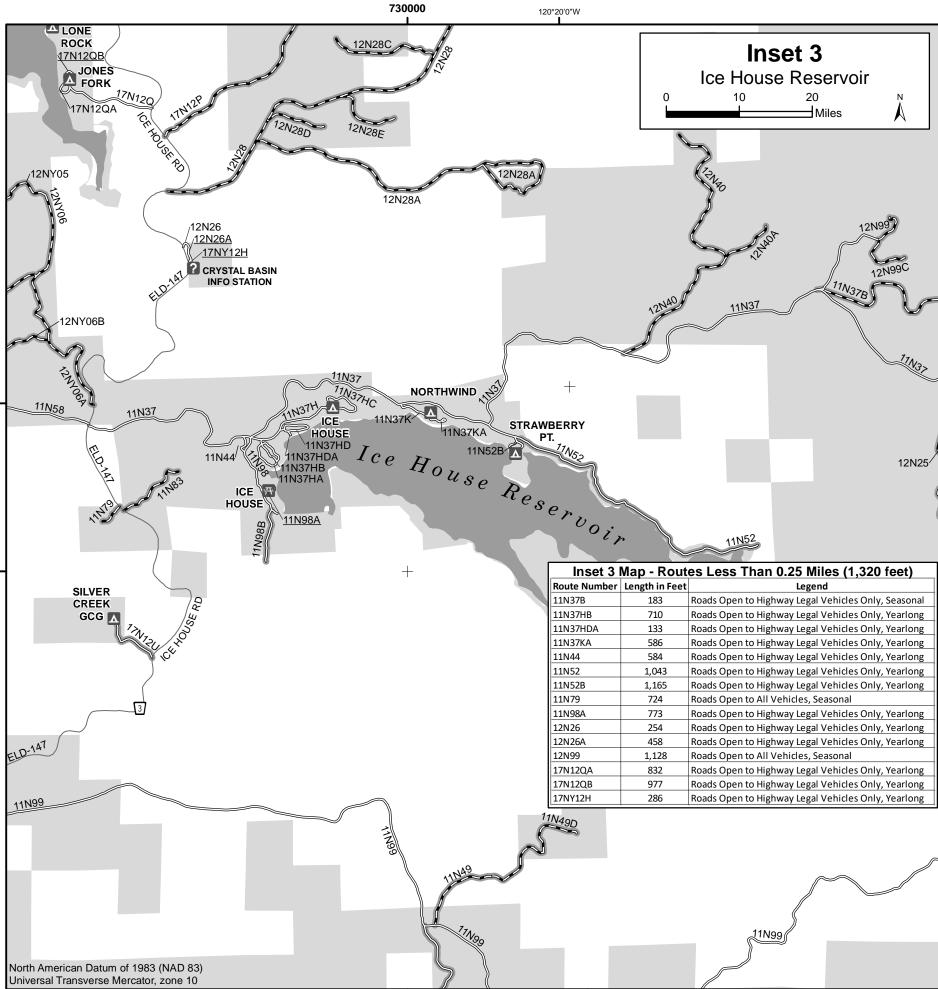
Seasonal Designation All routes with a seasonal designation are open from 04/01 to 12/31.

Route Number	Length in Feet	Legend
12N22E	1,176	Roads Open to All Vehicles, Seasonal
12N26	254	Roads Open to Highway Legal Vehicles Only, Yearlong
12N26A	458	Roads Open to Highway Legal Vehicles Only, Yearlong
12N30B	1,073	Roads Open to All Vehicles, Seasonal
12N30JA	529	Roads Open to Highway Legal Vehicles Only, Seasonal
12N30JB	478	Roads Open to Highway Legal Vehicles Only, Seasonal
12N30K	1,199	Roads Open to Highway Legal Vehicles Only, Seasonal
12N30N	998	Roads Open to All Vehicles, Seasonal
12N30P	517	Roads Open to All Vehicles, Seasonal
12N30R	960	Roads Open to Highway Legal Vehicles Only, Yearlong
12N30S	803	Roads Open to Highway Legal Vehicles Only, Yearlong
12N33C	668	Roads Open to Highway Legal Vehicles Only, Yearlong
12N33E	697	Roads Open to Highway Legal Vehicles Only, Yearlong
12N35B	501	Roads Open to Highway Legal Vehicles Only, Yearlong
12N35BA	1,238	Roads Open to Highway Legal Vehicles Only, Yearlong
12N35C	734	Roads Open to Highway Legal Vehicles Only, Yearlong
12N52CA	1,050	Roads Open to Highway Legal Vehicles Only, Yearlong
12N52CD	1,245	Roads Open to Highway Legal Vehicles Only, Yearlong
12NY04B	496	Roads Open to All Vehicles, Seasonal
13N13C	1,304	Roads Open to All Vehicles, Seasonal
13N15C	851	Roads Open to All Vehicles, Seasonal
17N12QA	832	Roads Open to Highway Legal Vehicles Only, Yearlong
17N12QB	977	Roads Open to Highway Legal Vehicles Only, Yearlong
17NY12H	286	Roads Open to Highway Legal Vehicles Only, Yearlong

Universal Transverse Mercator, zone 10







FS-873-503